

The impact of digital architecture on cityscape

M. Mirgholami¹, S. M. Ghamkhar², M. Farokhi^{3,*}

Abstract

Digital architecture, as a proceeding architectural style, has caused fundamental evolutions in architectural design and building appearance via applying complex geometries and topologies. Computers and digital tools have truly altered the design process and architectural conception facilitating production of new eye catching forms. Avant-garde architectural forms have emerged from these changes in architectural design geometry which have influenced visual, physical and morphological features of cities.

In this article, the impact of digital architecture and various architectural types (topological, isomorphic, motion kinematics, metamorphic architecture, parametric, genetic) on cityscapes of different periods (ancient, contemporary and future cities) is explored. Through these digital tools, the cityscape of ancient cities, which are not available to us today, can be revitalized. Digitally designed urban spaces and forms can influence contemporary cityscapes and urban landscape due to their complex geometry and free forms, assisting cities to become museums of avant-garde architectural elements and attractive magnets for capital and tourism in globalizing world. These digital tools will have a profound influence on future cities with their parametric design, morphological patterns, digital façade fabrication systems and other methods. This paper is mostly focused on digital production of forms and urban landscape by elite groups (designers, planners, digital experts etc) and thus the effects of other economic, policy-making and more procedural aspects of urban design on the final product (city scape, urban morphology etc) are not applied here.

Keywords: Digital architecture, Cityscape, Parametric design, Computational design.

1. Introduction

Flying over Olympic park in Beijing- China, one can see a museum of avant-garde and spectacular architectural elements. The area's mega structures and diverse forms are quite different from other spaces in conventional cityscapes. London 2012 Olympic Site with diverse forms generated by a complex geometry similar to Beijing's case provides another example of such emerging new urban forms. Designing complex architectural forms via computational design and non-Elucide geometries is spreading all over the world thanks to new digital tools and software as cities are competing more over achieving a higher rank among other global cities to attract capital and tourists. This article aims to explore the impact of this new style and various architectural types on three types of cityscapes (ancient, contemporary and future) to provide a framework for analyzing their different features.

2. Digital Architecture

Digital thinking and design encompasses most stages of architectural design process; from initial concept and designs to building information management (BIM) and detailing , these days. Possessed with such method of architectural space creation, it seems that architectural design method is shifting from traditional ones to more innovative modeling and simulation techniques. Avantgarde styles can be interpreted and evaluated as new scientific paradigms for choosing new conceptual framework and taking new aims, methods and values [1].

The emergence of advanced digital architecture tools has resulted in enrichment of architectural ideas and concepts and change of design methodology. Digital methodology helps to enhance generative and performative processes. It creates forms, that were impossible to generate on paper before. Therefore, the architectural culture has changed and digital architecture replaced new geometries and non-Euclidean geometry to create innovative forms and spaces. Until two decades ago, complex geometric researches for form production in architecture was limited to presence of parabolids or hyperbolids used in concrete shells, tensile or pneumatic structures. But now, the extension of CAAD (computer

^{*} Corresponding author: Farokhy.m@gmail.com

¹ Assistant Professor of Urban Design at Tabriz Islamic Art University 2 Architect, The Department of Architecture at Tabriz Islamic Art University

³ Urban designer, PHD student of urban design, Bu-Ali Sina University, Hamedan

aided architectural design), creates a new pattern in architectural design which leans on new surface modeling techniques such as mesh or NURBS (Non Uniform Rational B-Spline) that are basic design tools in AutoCAD, Rhino, 3D Max and Digital Project softwares. Thus, with the change of geometry, architectural forms have also transformed resulting in a rapid evolution in the appearance of buildings. Therefore, digital architecture has transformed the urban land scape [2].



Diagram 1. The impact of digital architecture on geometric shapes , architectural forms and cityscapes (Authors)

The evolution and effects of digital architecture on cityscape are studied in this article across three contexts:

- 1) Ancient cities
- 2) Contemporary cities
- 3) Future cities



Fig. 1. The Citadel of Bam, before earthquake. http://www.pbase.com/roozbeh/image/71827166

2.1. The application of digital architecture in regeneration of ancient cityscape

To define the impact of digital architecture on regeneration of ancient cityscapes, we can refer to the possibility of virtual regeneration of ancient cities with little or no trace or signs due to different disasters like earthquake, war and other.

One of the most appropriate methods for regeneration of these cityscapes in an accurate way is to use digital modeling and simulation. By creating a detailed 3D model of a heritage site, its physical environment can be reconstructed virtually which is faster and cheaper than a physical one.

An example of such application of digital architecture, is remodeling of Bam City which was destroyed immensely on 26th December 2003 after an strong earthquake. Old Bam was one of the most important cities of the state of Fars-Iran and the biggest muddy complex in the world. The origins of Bam can be traced back to the Achamendian Period.



Fig. 2. The Citadel of Bam after earthquake. http://explow.com/2003_Bam_earthquake

Bam and its cultural landscape represent an exceptional testimony to the development of a trading settlement in the desert environment of the central region of Asia. The historical Citadel of Bam was and urban landmark in for the whole city and its surrounding landscape.

After the earthquake, a team including some Iranian and Japanese experts, worked on 3D modeling of Bam. They produced a virtual reality space of Bam. Now, the regenerated model of Bam city and its urban landscape enables tourists and interested people to have a virtual tour of this missing city. The team used data such as 2D-maps, photos, cartography maps, movies, textural explanations and sketches in order to create 3D models of the ruined city. Then, they did analytical and comparative research on these data to complete the basic resources for modeling and finally developed a 3D simulation of city buildings by using state-of-the-art 3D modeling techniques and tools like AutoCAD and 3D-MAX studio softwares [3].

Nowdays, to create 3D models and produce data on entire urban fabric, a method is proposed by Avideh Zakhor which involves scanning of the urban landscape using fast 2D laser scanners and digital cameras mounted on a truck or plane.




Fig. 3. 3D model of Citadel of Bam and its landscape [3]

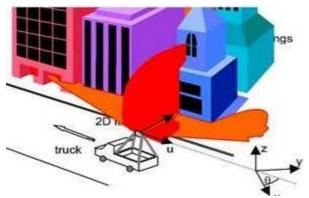


Fig. 5. Experimental setup for data acquisition process [4]

As described in [4], the data acquisition system is mounted on a truck and consists of two parts: a sensor module and a processing unit . The processing unit consists of a dual processor PC, large hard disk drives, additional electronics for the power supply and signal shaping ; the sensor module consists of two 2D laser scanners, a digital camera and a heading sensor. It is mounted on a rack at a height of approximately 3.6 meters, in order to avoid moving obstacles such as cars and pedestrians in the direct view and the scanners have a 180 field of view. Both 2D scanners are facing the same side of the street. One is mounted vertically with the scanning plane orthogonal to the driving direction, and the other is mounted horizontally with the scanning plane parallel to the ground and is used for position estimation by scan-toscan matching.

In this way rather than estimating the relative movement from odometry, we derive it from scan-to-scan matching. The horizontal 2D scans are captured continuously while driving, and as such, successive scans overlap significantly. Taking one scan as reference, we can approximate it with a series of line segments and match the points of a successive.

By means of this method, 3d models of ancient cities can be created and saved so whenever necessary they can be rebuilt and their landscapes can be retrofit and indeed, this way, ancient urban landscapes can be reserved for ever.



Fig. 4. Introductory Walk-through Video of 3D CG Reconstruction of the Citadel of Bam , From west of Saabaat House to Barrack [3]



Fig. 6. 3D scene of buildings [4]

2.2. Digital architecture and its impact on contemporary cityscapes

Cityscape is a complex composition of architectural forms and other urban components in the city. Today, we are wittnessing a series of architectural elements and buildings which interact with other urban components and shape the hole cityscape.

Nowadays, because of variation in architectural forms, as a result of a big revolution in design processes, various cityscapes have evolved. Digital design of buildings and structures in contemprory urban environments and new developments such as waterfronts, urban regeneration projects, themed urban landscapes, residential and corporational complexes etc create a visual diversity and difference in their landscape. Several type of computational architectures in urban environments can be identified based on the underlying design concepts such as topological space (topological architecture), isomorphic surfaces (isomorphic architecture), motion kinematics and dynamics (animate architecture), keyshape animation (metamorphic architecture), parametric design (parametric architecture) and genetic algorithms (evolutionary architecture). Because of basic differences in geometry and use of free and complex forms, this diversity can proceed until converting the digitally designed buildings to an urban avant-garde element [2].

Therefore, this new architectural language is making fundamental revolutions in cityscape due to its dynamic curve-linearity geometry. For instance, the Olympic Game Park in Beijing-China, has played a major role in Beijing's urban landscape metamorphosis. Construction of digitally designed speculated olympic venues turned to be outdated and it change from traditional socialist capital to an avantgarde architectural museum. Now, this eye catching sight of metropolis has changed into a city brand which is a gateway for political and economic proceedings for china [5].

Meanwhile, there are some questions which need to be speculated: What will happen to cityscape's regular system if the number of these structures increases? Does it seem to be a sign/predictor of disorder in landscape? Undoubtedly to answer these questions, it should be noted that, by increasing the number of digitally designed buildings, the number of these unrepeated urban elements will be increased. And if we construct digitally designed structures as individual architectural designs, without predicting their relations with the rest of city landscape, because of the significant (great) differences among geometry, form, design methods and applied materials that are not similar to each other, we will be witnessing new features of cities. For instance, in Beijing two digitally designed mega-structure projects (water cube and bird nest) are stood adjacent without any harmony, just as two urban avant-garde (spectacular) elements. While each of them, individually, has unique design philosophy, visual and mental reaction are not seem to be quite different and un-familiar to each other. Thus in today's urbanism and cityscape design we will be expecting a new era which provides us two choices for cityscapes: acceptance of different urban spaces in any shape or refusing such diversity and achieving a unique, coherent and harmonious landscape. This phenomenon has been predicted by Relph [6] in his book as he mentions characteristics of post-modern urban landscapes.



Fig. 7. water cube and bird nest in Beijing-China (Photo via Wikipedia)

Digital architectural design method, styles and tools are not the only factors to be blamed for this emerging diverse, flexible, less-controllable urban landscape as in postfordist cities flexible transition of capital, human resource and commodities has made rigid planning less effective, but it can be said digital design has facilitated and encouraged this flexibility and diversity.

Now, digital architecture is going to create cities with

turbulent, different and diffused contents and full of urban avant-garde elements. This phenomenon of the late twentiethcentury urban landscape has been predicted by Relph (1992: 236-7) as "eclectic cityscape" [6] within which:

"almost any type of urban landscape has become both possible and popularly acceptable-old and quaint, new and quaint, modernist, decorated modernist, flashy, hi-tech, sleek, vernacular or frankly fake ...the consequence in the near future could easily be urban landscapes which are a chiaroscuro of increasingly flashy, unrelated and pointless patches, a post-modern, late-modern monotony-in variety".

Relph identifies two co-existent types of urban landscape in 20th century cities which he terms "modern cityscape" and "postmodern townscape". A post modern townscape in Relph's view has qualities such as quaint space, textured facades, stylishness, reconnection with the local setting and pedestrian/automobile split. The impact of digitally designed urban forms however has received little attention in Relph's analysis of cityscapes.

Acceptance of eclecticism and patchy types of digitally designed buildings will result in emergence of urban landscapes without harmony, coherence and order can have a deep effect on urban landscape. On the other hand, we cannot ignore advances in digital architecture and conceal it behind ordered cities. Thus proper digital architecture and decisions, altogether, can result in optimum outcomes.

If we consider digital design as subset of digital urbanism such as parametric urbanism, we can construct digitally designed structures with a deep harmony with their environment and landscape. It should be noted that an ordered cityscape is not a linear one. In fact digital design does not disorganize the orders. It just uses an alternative geometry and due to this change, the implicit order behind it will change too, and a new different order will emerge. A good example to describe the essence of the new geometrical order is nature. In nature, we have nearly no straight line; and no two exactly similar elements. The nature is made of fractals and other shapes with non-Euclid geometries. But considering the nature's organic order, we can redefine cities urban landscapes and ordered landscapes [7].

2.3. Digital architecture and cityscape of future cities

Digital technologies will make a great impact on urbanism and cityscape design in the future. Avant-garde architecture and urbanism are going through a new era of refashioning the discipline.

Among digital design methods, parametricism is a new style based on advanced parametric design systems, computational and scripting methods. Parametricism has some taboos and dogmas which formulates its design approach Its taboos include avoiding rigid geometric primitives and Euclidean shapes like squares, triangles, circles and also putting unrelated systems together and repeating systems in a simple way. Parametricism dogmas are designing parametrically flexible forms and juxtaposition related systems which differ at varying rates.

Parametricism uses advanced computational

geometrically free forms and complicated computation in order to design optimum urban cities and cityscapes. Today, we can design continuous and harmonic landscapes. Parametric modeling tools like GC^1 or DP^2 and computationally advanced design scripting tools like (in Mel-script and Rhino-script) come to enhance the quality of urbanism and landscape design.



Fig. 8. Parametric design for future Istanbul [9]

For instance Zaha Hadid's architectural style has developed a parametric master plan for modeling future Istanbul- Turkey to reduce pressure on the city's historic core. Istanbul has a great memory of the past. In this city, past, present and future are combined together in a unique organism. To achieve the parametric model of the future Istanbul, architects challenged between two primary fabric topologies of the city, modern towers and border blocks. These two objects were considered as generative components which led to producing diverse patterns for the city morphology. To emphasize the path network, towers stand on the cross points. Blocks with a distinct different height from the towers, are located in two path network sides [8] .So, Istanbul will have a computed urban landscape made of two types of urban topologies interacting together as much as possible. It is obvious that the complex cityscape in such future cities is the direct consequence of digital design processes.

Another example, as a smaller scale urban project is the design of Federation Square by LAB studio in Melbourne Australia.Federation Square, the new civic precinct in the heart of Melbourne, was the winning project in an international design competition and Lab architecture studio's first realized buildings. The project covers an area of 3.6 hectares, an entire city block above the railway tracks, and consists of nine separate cultural and commercial buildings with a combined area of 45,000 square meters.

This project consists of a complex of buildings combined with an open plaza which provide a gathering place for people for different events and has become a landmark for Melbourne city. Digital softwares were employed to create the fractal façade of the building. This facade is based on triangular shapes that allow differentiation of individual buildings, whilst maintaining an overall coherence [9].



 Fig. 9 & 10. Federation Square and complex of buildings (the Australian Centre for the Moving Image (ACMI), SBS (Australia's multi-cultural broadcaster), Melbourne's Visitor Information Centre) designed by LAB Studio has given a new character to the urban landscape near Yarra River [9]

Also, there are some softwares for digitally produced urban design which can affect cityscape in a vast scale. These softwares used for design of regulated feature cities include: CityEngine ³, CityZoom ⁴, CityCAD ⁵, CyberCity 3D ⁶ and AutoCAD Civil 3D ⁷ and they have some

¹ Generative Components is parametric CAD software that epitomizes the quest to bring parametric modeling capabilities of 3D solid modeling into architectural design.

 $^{^2}$ Design procedures specify how design work is carried out with the CAD/CAM/CAE system and define interfaces with any manual methods

³ CityEngine is a three-dimensional (3D) modeling software application developed by Esri and is specialized in the generation of 3D urban environments. With the procedural modeling approach, It enables the efficient creation of detailed large-scale 3D city models with merely a few clicks of the mouse instead of the time-exhaustive and workintensive method of object creation and manual placement.

⁴ CityZoom is a Decision Support Computational Environment for urban planning which not only provides CAD tools, but allow users to evaluate and to modify, according to the results of the analysis, the city model.

⁵ CityCAD is a new computer-aided-design application for conceptual urban master planning of sites from 1 ha up to 200 ha and more in size and enables integrated, holistic analysis of urban masterplans in the early design stages.

⁶ CityEngine is a stand-alone software product that transforms 2D GIS data into smart 3D city models. It is the tool of choice for huge 3D city models in GIS, urban planning and entertainment production. CityEngine is integrated with ArcGIS and shares 3D city scenes in the browser.

capabilities to incorporate an urban ontology, to respond to the planning regulations and strategies, to include a generative design model and provide an interactive visualization of data. They are used as powerful means to design and develop future cities and landscapes.




Fig. 11. Impact of digital design on future cityscape of Istanbul [9]

Besides, great improvements in CAM⁸ as a significant outcome of computer soft wares' usage to control machine tools and related machinery in the manufacturing of façade panels and other building components will lead to vary the appearance of buildings and urban elements which impacts on cityscape texture [10].

3. Conclusions

During the last decade emerging technologies have begun to influence central issues in design theory and these developments have begun to exert significant influence on the theoretical, conceptual and methodological contents of architectural design.

Today, with emergence of computational design tools and fundamental evolutions in architecture design process, a new window called digital architecture is opened to architects. Innovative computational design tools generate complex geometries and topologies to create building's forms, facades and spaces and the architectural design process, from initials ideas to construction and final stages has been influenced. These diverse architectural forms has affected the cityscapes and visual/physical features of cities.

Investigation on influences and evolutions made by digital architecture on past, present and future cities indicates that cityscapes are regenerating and going through a new stage by means of digital architecture. Digital architecture can revitalize and recover the ancient demolished cityscapes quickly by constructing 3D models via methods like laser scan and point cloud.

In contemporary cities, digital architecture using complicated geometries and designing unique non-linear

architectural free forms has converted the skyline to sky curves and has affected cityscape rhythms. These elements, despite extraordinary eye catching forms, will impose some turbulence on city visual features If their arbitrary design approach regardless to their urban context continue to determine urban cityscapes.

Additionally, digital architecture has some impacts on future cities and future urban design. By processing computational design science and enhancement in tools and facilities of generating complicated forms, applying digital architecture as a new style will assist planners and designers in creating new urban patterns, blocks, morphologies and cityscapes. In this case, because of using new architectural languages such as parametricism or algorithmic design that have a pure order beside their variations will not be witnessed as disordered in cityscapes.

References

- [1] Leach Neil. Digital Cities, Architectural Design, 2009.
- [2] Kolarevic Branko. Digital Morphogeneis and Computational Architectures, Constructing The Digital Space, 2000.
- [3] Andaroodi Elham, Kinji Ono, Kitamoto A. 3dimentional Reconstitution and Virtual Reality Bam and Its Cultural Landscape, 2008.
- [4] Frueh Christian, Avideh Zakhor. 3D model gereration for cities using aerial photographs and ground level laser scans, IEEE Conference on computer vision and pattern recognition, Kauai, 2001, Vol .2.2, pp. 31-38.
- [5] Ong Ryan. New beijing, great olypics: beijing and its unfolding olympic legacy, Stanford Journal Of East Asian Affairs, 2004, No. 25, Vol. 4, pp. 35-49.
- [6] Relph Edward. The Modern Urban Landscape. The Johns Hopkins University Press, Baltimore, 1992.
- [7] Liauw Laurence. New Urban China, Architectural Design, 2008.
- [8] Arkut Ulu E, Arkut B, Gun OY. Future community in istanbul. an interpretation of istanbul to generate a new urban life, 28th Conference Of Future Cities, ECAADE 28, Zuritch, Switzerland, 2010.
- [9] Allen Tony. Lab architecture studio Federation Square, Melbourne, Australia, 2003. http://www.arcspace.com/architects/Lab/federation_squar e.html . April 18, 2012.
- [10] Steino N. Parametric thinking in urban design, 28th Conference of Future Cities, ECAADE 28, Zuritch, Switzerland, 2010.
- [11] Broudehoux Anne-Marie. Spectacular beijing: the conspicuous construction of an olympic metropolis, Journal of Urban Affairs 29, 2007, No. 4, pp. 383-399.
- [12] Gil J, Beirao J, Montenegro N, Daurte J. Assessing computational tools for urban design. towards a city information model, 28th Conference of Future Cities, ECAADE 28, Zuritch, Switzerland, 2010.
- [13] Kontik T. Digital architectural design as exploration of computable functions, International Journal of Architectural Computing, 2008, No. 1, Vol. 8, pp. 1-16.
- [14] Macros CL. New materiality: digital fabraication and open form, notes on the arbitrariness of architectural form and parametric design, International Conference On Innovative Methods In Product Design, Venice, Italy, 2011.
- [15] Mc Grath Brian. Digital Modelling For Urban Design, 2008.

⁷ AutoCAD Civil 3D is a Building Information Modeling (BIM) solution for civil engineering design and documentation. It helps civil engineering professionals working on transportation, land development and more easily and efficiently explore design options, analyze project performance, and deliver consistent, higher quality documentation all within a familiar AutoCAD environment.

⁸ Computer aided manufacturing (CAM) is the use of computers and computer software to guide machines to manufacture something, usually a part that is mass-produced.

- [16] Ono Kinji, Andaroodi E, Einifar A, Matini M. 3DCG Reconstitution and Virtual Reality of UNESCO World Heritage In Danger, The Citadel Of Bam, Progress In Informatic, 2008.
- [17] Oxman R. Digital Architecture As a Challenge For Design Pedagogy: Theory. Knoeledge. Models and Medium, Design Studies, 2008, No. 2, Vol. 29, pp. 99-120.
- [18] Pico A. Digital Culture In Architecture, Birkhäuser Architecture, 2010.
- [19] Turkienicz B, Goncalves BB, Grazziotion P. city Zoom: a Visualization Tool For The Assessment of Planning Regulations.